



Planning, Environment & Economy, Flintshire County Council, County Hall, Mold, Flintshire, CH7 6NF.

Chief Officer: Mr Andrew Farrow

Legend



Planning Application Site

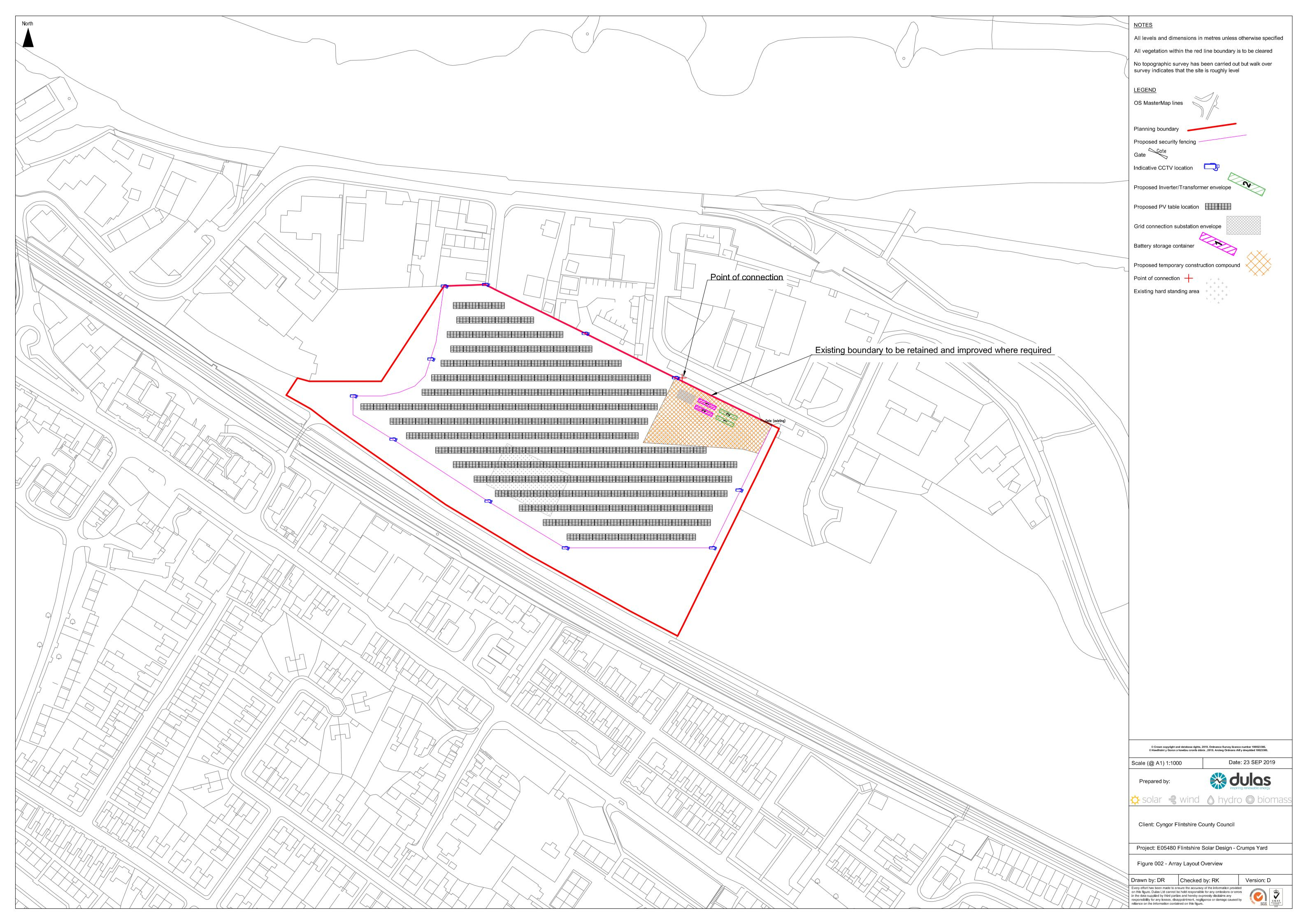
Adopted Flintshire Unitary Development Plan Settlement Boundary

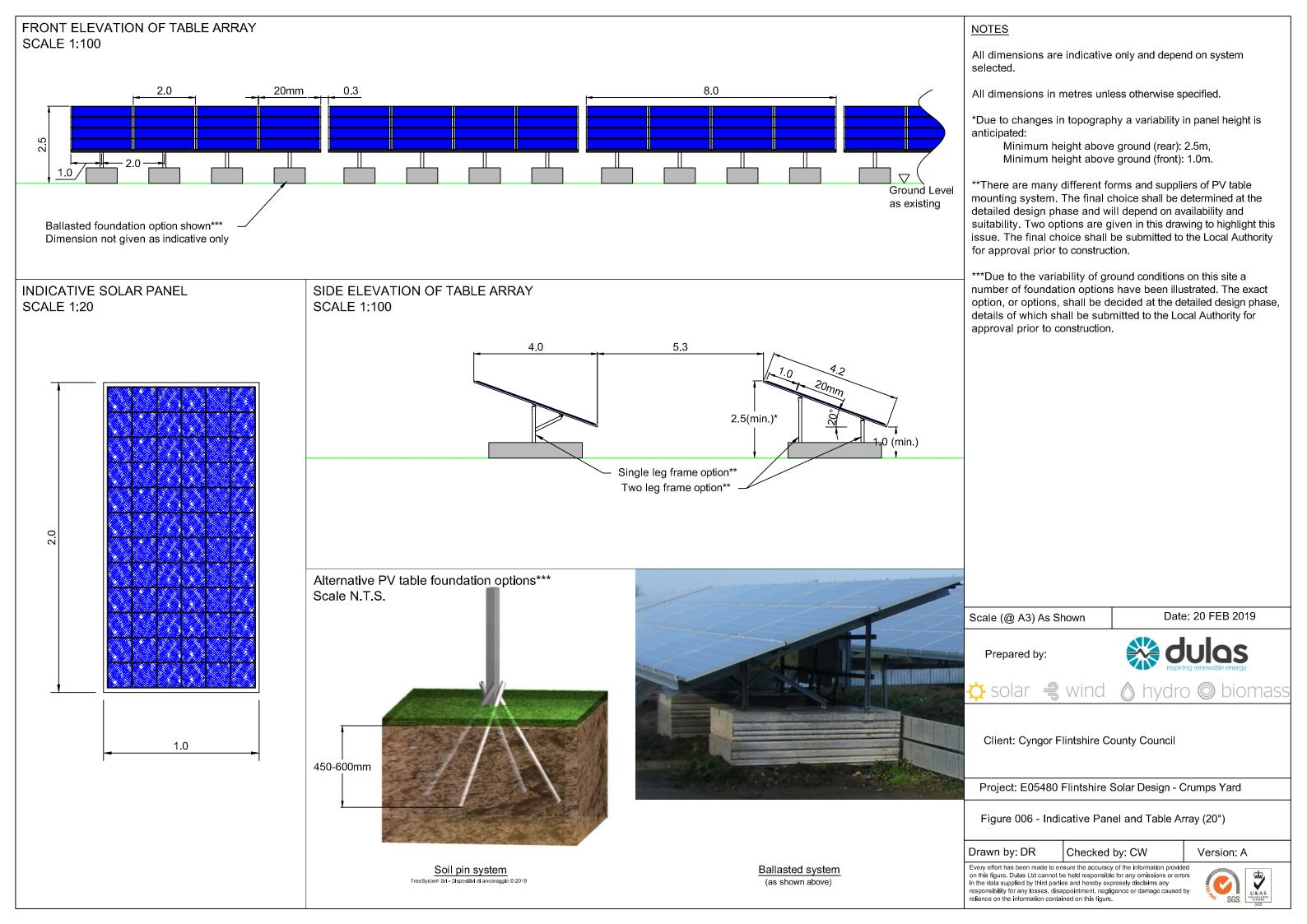
This plan is based on Ordnance Survey Material with the permission of the Controller of Her Majesty's Stationery Office. © Crown Copyright. Unauthorised reproduction infringes Crown Copyright and may lead to prosecution or civil proceedings. Licence number: 100023386. Flintshire County Council, 2020.

Map Scale 1:2500

SJ 2969 OS Map ref

60765 Planning Application





4.85 3.00 Ground Level as existing ∇ North (front) Elevation 10.88

10.48

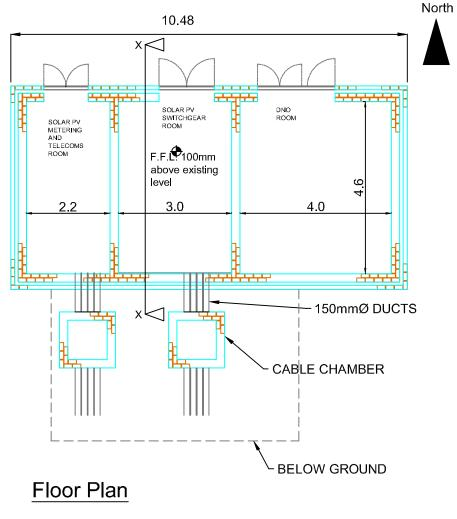
South Elevation

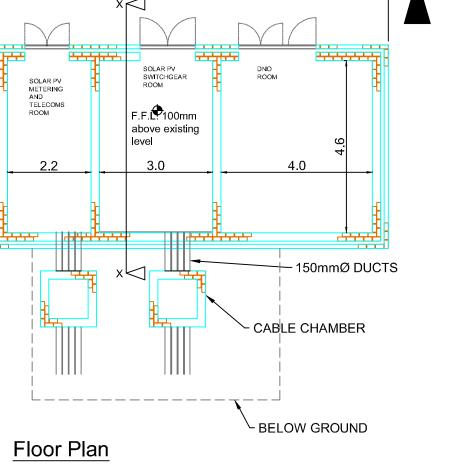
Section X-X

5.38

West Elevation

Roof Plan





NOTES

North

All levels and dimensions in metres unless otherwise specified.

Levels are relative to Ordnance Datum Malin Head.

This drawing illustrates an indicative structure. Final layout shall be decided during the detailed design phase of the project and shall be submitted to the Local Authority for approval.

Date: 15 FEB 2019 Scale (@ A3) 1:100

Prepared by:











Client: Cyngor Flintshire County Council

Project: E05480 Flintshire Solar Design - Crumps Yard

Figure 007 - Indicative MV Substation Layout

Drawn by: DR

Checked by: CW

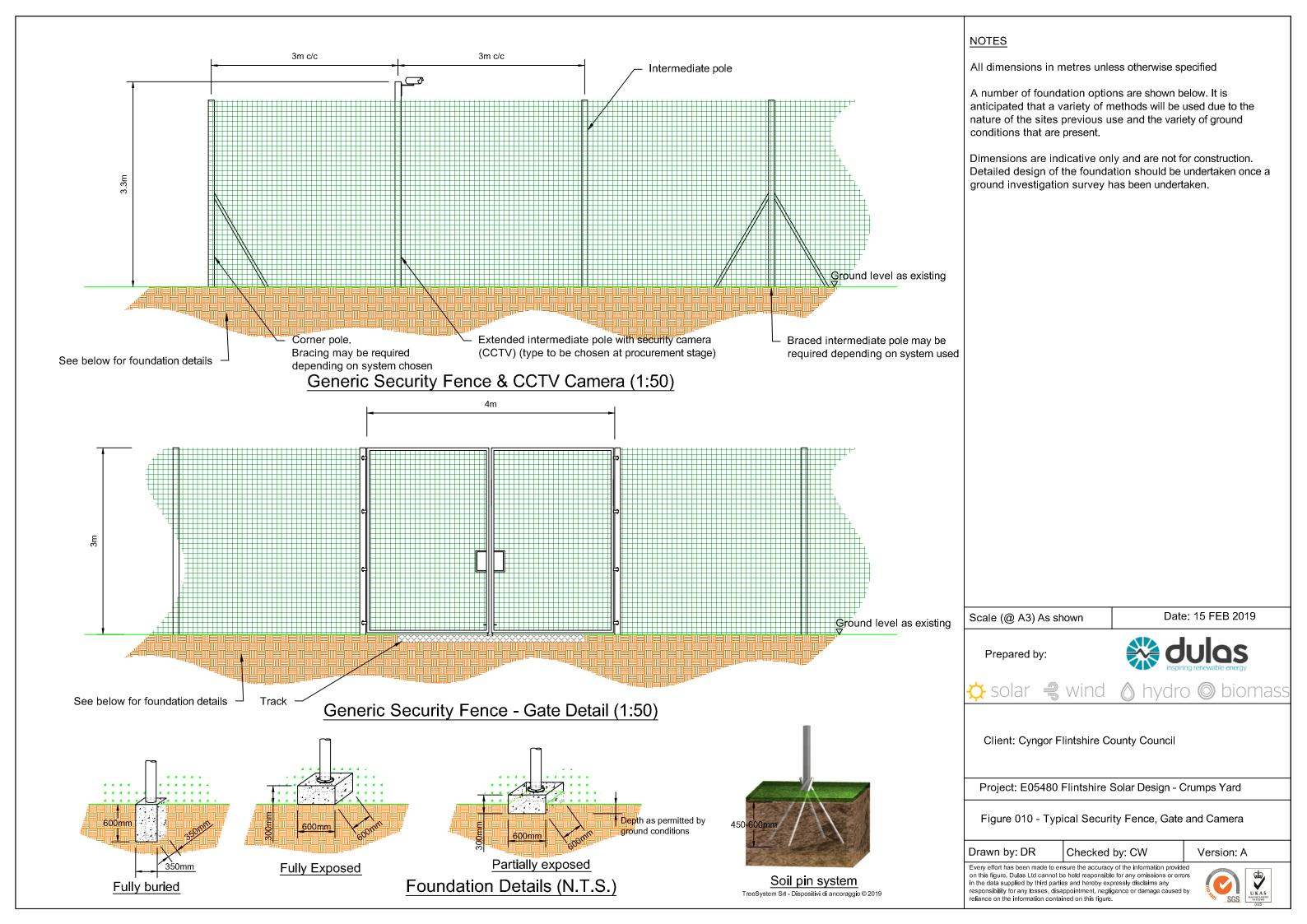
Version: A

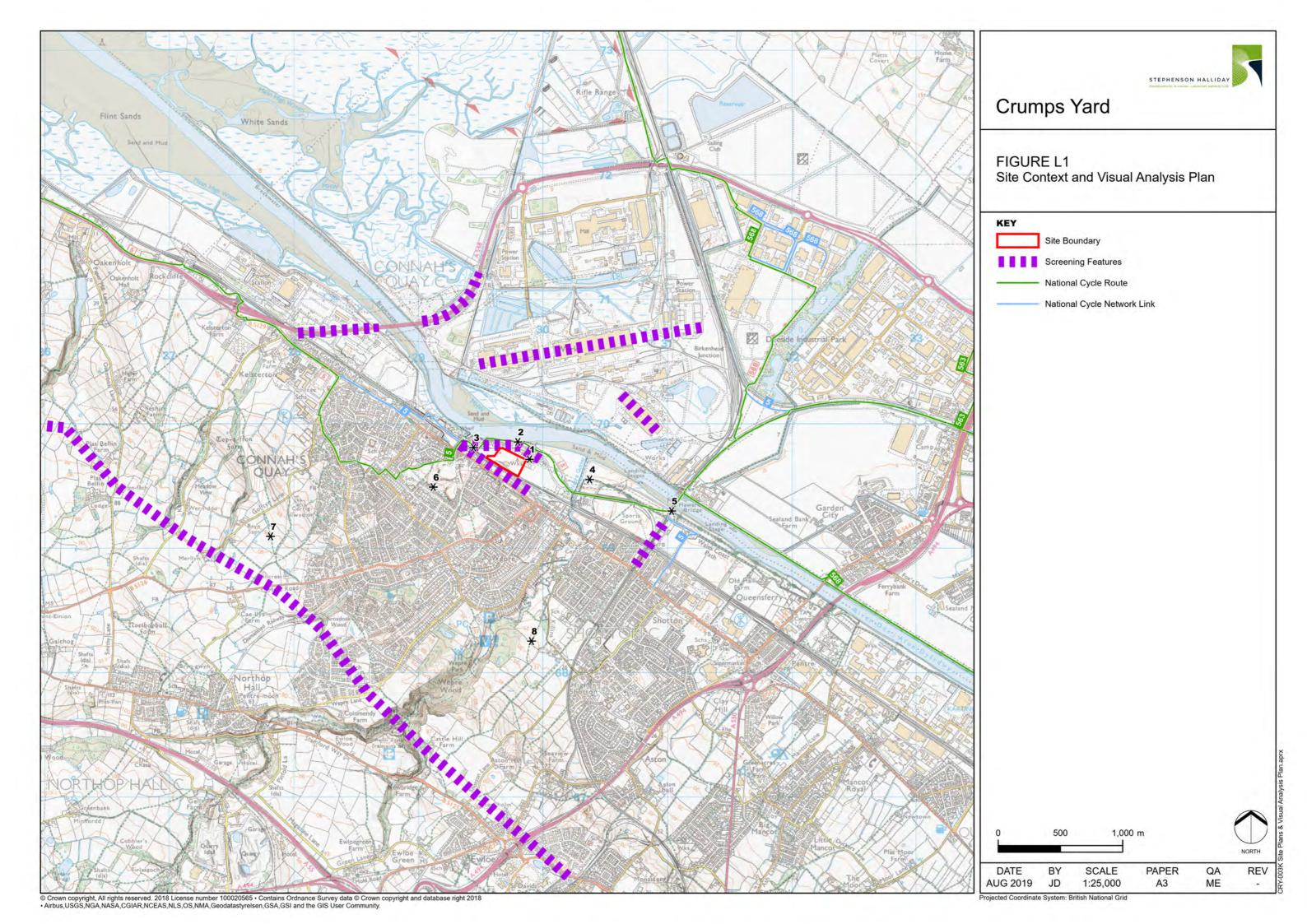
Every effort has been made to ensure the accuracy of the information provided on this figure. Dulas Ltd cannot be held responsible for any omissions or errors in the data supplied by third parties and hereby expressly disclaims any responsibility for any losses, disappointment, negligence or damage caused by reliance on the information contained on this figure.















Crumps Yard

FIGURE L2


Aerial Photograph (Aerial Imagery Captured 27/09/2018)

KEY


Site Boundary

0 50 100 m

DATE BY SCALE PAPER QA REV
AUG 2019 JD 1:2,500 A3 ME -



PHOTOGRAPH 1: VIEW WEST FROM DOCK ROAD AT SITE ENTRANCE (40 DEGREES HORIZONTAL INCLUDED ANGLE)



PHOTOGRAPH 2: VIEW SOUTH FROM WALES COAST PATH / DOCK ROAD (40 DEGREES HORIZONTAL ANGLE INCLUDED)

PHOTOGRAPHY NOTES:


Camera: Lens: Date:



Crumps Yard Solar Farm			FIGURE L3	
			Site Photographs	
Date: JUN 2019	By: ME	Ckd: MF	Paper Size: A3	Rev : -



PHOTOGRAPH 3: VIEW SOUTH EAST FROM WALES COAST PATH / DOCK ROAD (40 DEGREES HORIZONTAL INCLUDED ANGLE)




PHOTOGRAPH 4: VIEW NORTH WEST FROM WALES COAST PATH (40 DEGREES HORIZONTAL INCLUDED ANGLE)

PHOTOGRAPHY NOTES:


Camera: Lens: Date:



Crumps Yard Solar Farm			FIGURE L4	
			Site Photographs	
Date: JUN 2019	By: ME	Ckd: MF	Paper Size: A3	Rev:-



PHOTOGRAPH 5: VIEW NORTH WEST FROM HAWARDEN BRIDGE / NATIONAL CYCLE ROUTE 5 (40 DEGREES HORIZONTAL INCLUDED ANGLE)



PHOTOGRAPH 6: VIEW NORTH EAST FROM CONNAH'S QUAY CENTRAL PARK (40 DEGREES HORIZONTAL INCLUDED ANGLE)

PHOTOGRAPHY NOTES:


Camera: Lens: Date:



Crumps Yard Solar Farm			FIGURE L5	
Crumps faru Solai Farin		Site Photographs		
Date: JUN 2019	By: ME	Ckd: MF	Paper Size: A3	Rev:-



PHOTOGRAPH 7: VIEW NORTH WEST ALONG NORTH WALES COAST LINE (40 DEGREES HORIZONTAL INCLUDED ANGLE)



PHOTOGRAPH 8: VIEW NORTH FROM PUBLIC FOOTPATH OFF KILLINS LANE (40 DEGREES HORIZONTAL INCLUDED ANGLE)

PHOTOGRAPHY NOTES:

Camera: Lens: Date:



Crumps Yard Solar Farm		FIGURE L6		
Crumps faru Solar Farm			Site Photographs	
Date: JUN 2019	By: ME	Ckd: MF	Paper Size: A3	Rev:-

Statement from local Ward member

RE: REPRESENTATIONS AT PLANNING COMMITTEE FOR PLANNING APP REF: 060765

As one of the local members I support the application as long as it complies with our policy's.